
Land South of Burford Road, Minster Lovell

British Standards 5837:2012 Tree Survey: Arboricultural Impact Assessment, Method Statement and Tree Protection Plan



Client:

Catesby Strategic Land Ltd

Report Reference:

RSE_4967_R2_V1

Issue Date:

November 2022





East Midlands:	West Midlands:	Yorkshire:	
Osprey House	Cabin 53	Studio 9	info@rammsanderson.com
Merlin Way	Dunston Business Village	1 Hartley Street	www.rammsanderson.com
Ilkeston	Stafford Road	Heeley	
Derbyshire	Stafford	Sheffield	
DE7 4RA	Staffordshire	S2 3DJ	
[T] 0115 930 2493	ST18 9AB		
(Issuing Office)	[T] 01785 711 575		

Project Details	
Client:	Catesby Strategic Land Ltd
Project:	Land South of Burford Road, Minster Lovell
Reference	RSE_4967_R2_V1
Report Title	BS 5837:2012 Tree Survey, Arboricultural Impact Assessment (AIA), Arboricultural Method Statement (AMS) & Tree Protection Plan (TPP)

DISCLOSURE:

The information provided within this report has been prepared and provided as true and in accordance with the Chartered Institute of Ecology and Environmental Management's (CIEEM) Code of Professional Conduct. It is intended for the sole use of the Client and their agents in accordance with the agreement under which our services were performed. Unauthorised communication, reproduction or usage of this report by any party other than the aforementioned is prohibited. No warranty, express or implied, is made as to the advice in this report or any other service provided by RammSanderson Ecology Ltd. This report has been prepared by an ecological specialist and does not purport to provide legal advice. RammSanderson is a trading name of RammSanderson Ecology Limited, as registered in England & Wales (Company No.: 8999992).









Document Control						
Originated:	Jake Mellor BSc (Hons) FdSc, MAborA	Senior Arboriculturist	J.A.M.	01/11/2022		
Reviewed:	Oliver Ramm BSc MCIEEM	Director	CM	04/11/2022		
Issued to Client:	Jake Mellor BSc (Hons) FdSc, MAborA	Senior Arboriculturist	J. A.m	04/11/2022		

1 EXECUTIVE SUMMARY

- i RammSanderson Ecology Ltd was instructed by Catesby Strategic Land Ltd to carry out an assessment of trees at Minster Lovell, Witney which follows the guidance of British Standards 5837:2012 'Trees in relation to design, demolition and construction Recommendations', and to provide a report on the arboricultural implications to the proposed development of the site.
- ii The current development proposals are for Outline planning permission for the development of up to 140 dwellings (Use Class C3) including means of access into the site (not internal roads) and associated highway works, with all other matters (relating to appearance, landscaping, scale and layout) reserved.
- iii A current topographical survey of the site in AutoCAD format has been provided and this formed the basis for the Tree Constraints Plan.
- Following consultation with the client regarding the arboricultural constraints, a site layout plan has been produced which is considered represent the most appropriate integration between the new buildings and existing trees. A provided AutoCAD copy of this proposed site plan (Drawing Reference: 466_Framework Plan_Rev E) has been considered during the Arboricultural Impact Assessment and used to produce Tree Protection Plan.
- v The content and scope of this report is listed below:
 - BS 5837:2012 Tree Survey and Categorisation
 - Arboricultural Impact Assessment
 - Arboricultural Method Statement
 - Tree Protection Plan

1.1 Findings and Recommendations

- i The survey assessed 52 individual trees, 2 groups of trees and 4 hedgerows. There was a low amount of vegetation cover on site, primarily confined to the perimeter of the site boundary.
- The survey identified 3 individual trees which are unsuitable for retention due to their condition (in proximity of development): T8, T18 & T21. These trees are recommended for removal in the interests of good arboricultural management. T43 & T47, are not located within proximity to the proposed development, therefore seen as suitable to retain as habitat (for a limited period).
- There are currently no tree preservation orders (TPO) at this location and the site is not situated within a conservation area. Therefore, none of the trees detailed within this report were subject to statutory protection at the time of the survey.
- iv The proposed development will require the removal of 1 individual trees (T9) and partial removal of 1 hedgerow (H1) to solely accommodate the proposed new site layout. Reference section 6.4 'Recommended Tree Removals' and Table 5 (Section 7.1) 'Summary of Recommended Tree Works' for more information.
- v As a result of the proposed removals of 1 low quality (Category C) tree and sections of 1 low quality hedgerow, the site will be subject to a low impact to its arboricultural and amenity value.
- vi Any losses will be mitigated against/compensated for through appropriate new tree planting, as part of the overall landscaping scheme for the development with the aim of maintaining an appropriate amount of tree cover whilst improving the long term arboricultural value of the site.
- Vii It is recommended that temporary protective fencing is erected in order to create a construction exclusion zone which adequately protects the retained trees from damage during the construction works. This fencing should be erected at the outset of the development before any activities are carried out or materials/ plant is brought onto the site. For full details see the Tree Protection Plan (Appendix D).

CONTENTS

1 <u>E</u>	XECUTIVE SUMMARY	
1.1	FINDINGS AND RECOMMENDATIONS	3
<u>2 IN</u>	NTRODUCTION AND BACKGROUND	6
2.1	PURPOSE AND SCOPE OF THIS REPORT	6
2.2	REGULATORY AND POLICY FRAMEWORK	6
2.3	SITE LOCATION AND CONTEXT	6
<u>3</u> <u>S</u>	URVEY METHODOLOGY	8
3.1	SURVEY METHODS	8
<u>4 L</u>	IMITATIONS	9
4.1	Survey	9
<u>5 R</u>	ESULTS	10
5.1	Surveyors	10
	STATUTORY TREE PROTECTION	10
5.3	TREE SURVEY	10
<u>6 A</u>	RBORICULTURAL IMPACT ASSESSMENT	12
-	Introduction	12
-	TREES SUITABLE FOR RETENTION	12
	ROOT PROTECTION AREAS (RPAS)	12
_	RECOMMENDATIONS FOR TREE REMOVALS	12
6.5	TREE LOSS EVALUATION	13
	RECOMMENDATIONS FOR TREE PRUNING	13
6.7	TREE PROTECTION PLAN	13
6.8	SHADING	13
	DIRECT DAMAGE	14
6.10		14
6.12	EXCAVATION/GROUND WORKS CONSTRUCTION WITHIN THE ROOT PROTECTION AREA	15 15
6.13		16
6.14		16
6.15		17
6.16	,	17
6.17		17
6.18		18

6.19	ISSUES TO BE ADDRESSED BY AN ARBORICULTURAL METHOD STATEMENT	18
7 A	RBORICULTURAL METHOD STATEMENT	19
7.1	RECOMMENDED TREE WORKS/REMOVALS	19
7.2	SUMMARY OF MITIGATION	20
7.3	ERECTION OF PROTECTIVE FENCING	20
7.4	ADDITIONAL GENERAL PRECAUTIONS OUTSIDE OF THE EXCLUSION ZONE	22
7.5	SITE MONITORING	22
7.6	GROUND WORKS, DEMOLITION & CONSTRUCTION WORKS	22
7.7	SOIL COMPACTION AND REMEDIATION MEASURES	22
	CONTRACTORS STORAGE, PARKING & ACCESS	23
	COMPLETION	23
	Tree Planting & After Care	23
7.11	CONTACTS	23
	FIGURES	
FIGU	RE 1: SITE LOCATION PLAN	7
FIGU	RE 2: CROSS SECTION ILLUSTRATING A PERMEABLE TARMAC SURFACE FINISH	16
FIGU	RE 3: DEFAULT SPECIFICATION FOR PROTECTIVE BARRIER © BRITISH STANDARDS	
	INSTITUTE	20
	RE 4:ALTERNATIVE SPECIFICATION FOR PROTECTIVE FENCING © BRITISH STANDARDS	
	INSTITUTE	21
	TABLES	
	IABLES	
TABL	E 1: SUMMARY OF CONDITIONS DURING SURVEY	10
TABL	E 2: SURVEY RESULTS	11
	E 3: MINIMUM DISTANCE BETWEEN YOUNG TREES OR NEW PLANTING AND STRUCTURE	
	AVOID DIRECT DAMAGE TO A STRUCTURE FROM FUTURE TREE GROWTH	14
	E 4: TRENCHLESS SOLUTIONS FOR DIFFERING UTILITY APPARATUS INSTALLATION	
	REQUIREMENTS	17
	E 5: SUMMARY OF RECOMMENDED TREE WORKS	19
IABL	E 6: SUMMARY OF MITIGATION REQUIREMENTS	20
	APPENDICES	
APPF	NDIX A: TREE SCHEDULE	24
	ENDIX A: THEE GOTTEBOLE ENDIX B: KEY TO SPECIES SCIENTIFIC NAMES	25
	ENDIX C: TREE CONSTRAINTS PLAN - RSE_4967_TCP_V1	26
	ENDIX D: TREE PROTECTION PLAN - RSE_4967_TPP_V1	27



2 INTRODUCTION AND BACKGROUND

2.1 Purpose and Scope of this Report

- This report has been prepared following the guidance within BS 5837:2012 'Trees in relation to design, demolition and construction Recommendations' Its purpose is to assess the likely arboricultural implications to the development proposals for the site and to be submitted in support of a planning application to the Local Planning Authority seeking consent for these proposals. It also provides arboricultural guidance on how the proposed development can be achieved while minimising any potential detrimental impacts to retained trees.
- In preparing this report, consideration has been given to the proposed layout, the condition of the trees, and the final use of the site with a focus on providing a harmonious, balanced environment between the trees, buildings, and the end users of the site.
- iii Whilst not definitive, the findings and any associated recommendations detailed within this report are considered reasonable, practicable, sustainable, and in the interests of promoting good arboricultural management.
- iv Recommendations included within this report are the professional opinion of an experienced Arboriculturist and are the view of RammSanderson Ecology Ltd. This is based on a review of the information provided by the Client, the brief, and a survey of the site. This report pertains to these results only.
- v This report and the survey(s) on which it depends have been carried out by a competent Arboriculturist.

2.2 Regulatory and Policy Framework

- Part VIII of the Town and Country Planning Act 1990 (as amended) and the Town and Country Planning (Tree Preservation) (England) Regulations 2012 enable a local planning authority to make a Tree Preservation Order (TPO) to protect specific trees, groups of trees, or woodlands in the interests of amenity. A TPO prohibits the cutting down, toppling, lopping, uprooting, wilful damage, and wilful destruction of protected trees without the local planning authority's written consent.
- Section 211 of the Town and Country Planning Act 1990 makes provisions to protect trees which are within a conservation area, but not the subject of a TPO. These provisions require anyone intending to carry out works to a tree within a conservation area to give the local planning authority 6 weeks' notice before carrying out certain works unless an exemption applies.
- iii The Forestry Act (1967) requires that a Felling Licence, issued by the Forestry Commission, is obtained before felling trees, unless an exemption applies; such exemptions include felling small quantities of trees (less than 5m³ of timber in any calendar quarter) or felling in specific areas (e.g. gardens).

2.3 Site Location and Context

- i The site is approximately 11.7ha in size, with the central grid reference of the site being SP 30641 10574.
- Trees, groups and the hedgerows are present entirely around the perimeter of the site, with the majority of the site comprised of arable fields with no canopy cover.
- iii Immediately to the north of the site is Burford Road. To the west and south of the site are additional arable fields, whereas the eastern boundary is bordered directly by a development site.
- iv The B4047 runs along the north boarder and the A40 runs in close proximity to the site to the south. The wider landscape is dominated by arable land and associated buildings, with the larger towns of Witney to the east and Carterton to the southwest.

Figure 1: Site Location Plan



© Google 2020, Image reproduced under licence from Google EarthPro

3 SURVEY METHODOLOGY

3.1 Survey Methods

- The site was visited on Thursday 28th July 2022 to carry out an assessment in accordance with BS 5837:2012
 - Trees in relation to Design, Demolition and Construction Recommendations.
- The weather at the time was dry, bright, clear and with a slight breeze and considered to be adequate for conducting the survey during which, the following information was collected:
 - Sequential reference number (recorded on the tree survey plan), including reference to type (tree, group, woodland, or hedgerow).
 - Species, listed by common name (a key to scientific names is provided at Appendix B).
 - Height.
 - Stem diameter measured @ 1.5m height (for trees with more than one stem, the combined stem diameter is recorded as per BS5837:2012 Section 4.6).
 - Branch spread (measured at the four cardinal points).
 - Existing height above ground level of first significant branch.
 - Life stage:

Y - Young,

SM - Semi Mature,

EM - Early Mature,

M - Mature,

OM - Over Mature.

- General observations, particularly of structural and/or physiological condition, and/or preliminary management recommendations as appropriate.
- Estimated remaining contribution (future life expectancy) in years (<10, 10+. 20+, 40+);
- Tree quality assessment category grading as per Section 4.5 and Table 1 of BS5837:2012. 'U' or 'A' to 'C' grading with the subcategory 1, 2 or 3 reflecting arboricultural, landscape or cultural values, respectively.

Notes: Only individual trees with a stem diameter of 75mm or greater are included in the survey. It is not always practical or necessary to record individual details for every tree within a group or woodland. Only basic details (height and species) for domestic hedgerows and significant shrubs were recorded. More substantial hedgerows (including evergreen screens) are generally recorded in a similar manner to groups of trees.

- iii The measurement conventions used were as follows:
 - Height, crown spread, and crown clearance was recorded to the nearest half metre for dimensions up to 10m and to the nearest whole metre for dimensions over 10m.
 - Stem diameter was recorded in millimetres, rounded to the nearest 10mm.
 - Any estimated dimensions (for offsite or otherwise inaccessible trees where accurate measurements cannot be taken) were clearly identified as such in the tree schedule (Appendix A).
- The survey includes all trees plotted on the provided topographical survey. Should any relevant trees on or adjacent to the site have been missed on the topographical survey, these have been included where appropriate. However, the positions indicated on any plans included within this report for all trees not included on the provided topographical survey have been approximated for the purposes of identification only, and if accurate locations are required these should be confirmed on site.

4 LIMITATIONS

4.1 Survey

- Each of the surveyed trees has been plotted and recorded as an individual tree or a tree group in accordance with the criteria detailed in section 4.4.2.5 of BS 5837:2012.
- The information contained within this report is based on the author's knowledge and experience in respect of tree related issues. Whilst the appropriate level of skill and care have been used, no investigative method can eliminate the possibility of obtaining partially imprecise, incomplete, or not fully representative information.
- iii Any survey work undertaken will have been subject to natural limitations, including seasonal and phenological aspects.
- iv Trees were assessed from ground level using the Visual Tree Assessment (VTA) method. The trees included in the survey were not climbed, no samples were removed, and no detailed internal investigation of decay was made.
- v Where other vegetation (e.g. ivy or dense ground cover) prevented full access to any tree, this is noted in the tree survey schedule (Appendix A). Dense ivy cover can prevent full access to a tree and so obscure the presence of cavities or other defects. Any such situations are noted in the tree survey schedule with, where appropriate, recommendations for the ivy to be removed and a re-inspection carried out. No ivy was removed from any tree during the survey.
- vi No liability can be accepted by RammSanderson Ecology Ltd. in respect of the trees unless the recommendations of this report are carried out under their supervision and within their recommended timescales. Acceptance of this report represents an agreement with the guiding principles and the terms listed.
- vii The findings and recommendations contained within this report are, assuming its recommendations are observed, valid for a period of twelve months from the date of survey. Trees are living organisms and their condition can change significantly over a relatively short period of time good practice dictates they are inspected on a regular basis for reasons of safety.
- viii Any hedgerows within the survey area were assessed solely for their general arboricultural condition and value. Further detailed assessment, following the Hedgerow Regulations 1997, is outside the scope of this report and no attempt has been made during this assessment to classify any hedgerow under the criteria within those Regulations.
- Tree rooting characteristics and soils are both enormously variable as are their interactions. This makes any attempts to quantify tree related subsidence risk assessment impossible. No attempt has been made to assess subsidence risk potential nor should any be construed.
- X The report relates only to the trees included within the Tree Schedule (Appendix A).

5 RESULTS

5.1 Surveyors

- i The survey was carried out by:
 - Jake Mellor B.A. (Hons) FdSc, MArborA, is a professional member of the Arboricultural Association with 10 years' experience within the arboricultural sector as an Arboriculturist, previously working as an Arborist gaining extensive knowledge/training within this field. He has completed the LANTRA Professional Tree Inspection course and has a attained a 'FdSc' in Arboriculture.
- ii The survey was completed during suitable conditions as detailed in the table below.

Table 1: Summary of conditions during survey

Abiotic Factor	Survey 1
Survey type	BS 5837:2012 Tree Survey
Date completed	Thursday 28th July 2022
Temperature	21 °C
Wind speed (Beaufort Scale)	2
Cloud cover	10%
Precipitation	0

5.2 Statutory Tree Protection

- i West Oxfordshire District Council confirmed, by email on the 10th of August 2022, that the site is not within a conservation area and that none of the trees detailed within this report are covered by a tree preservation order (TPO).
- The trees on the site are therefore not currently subject to any statutory protection and there are no restrictions on tree works being carried out at this location. However, it is recommended that immediately prior to carrying out any future tree works, further confirmation is obtained from West Oxfordshire District Council that the trees remain unprotected.

5.3 Tree Survey

- i The survey assessed 52 individual trees, 2 groups of trees and 4 hedgerows, the quality and value of which are summarised in the table below whilst full results of the tree survey are provided in the Tree Schedule (Appendix A).
- ii The site was mainly made up of arable land, bordered by hedgerows, with areas of tall herbaceous ruderal vegetation, grassland, and woodland.
- The majority of trees on site were of low arboricultural value (Category C), with 17 trees surveyed were of moderate quality (Category B) and 5 trees were unsuitable for retention in their current form (Category U).
- iv All groups and hedgerows surveyed were also considered to be of low arboricultural value (Category C).
- v The majority of the tree cover on site was along the northern boundary, with hedgerows and groups located along the eastern, western and southern boundaries.

Table 2: Survey Results

BS5837	7:2012 Tree Quality Assessment Category	Trees	Groups	Hedgerows	Total
A	Trees of high quality which are healthy and attractive with high visibility and no significant defects, and which can make a substantial contribution for a minimum of 40 years	1	0	0	1
В	Trees of moderate quality which are healthy and attractive but with some remediable defects such that they are in a condition to be able to make a significant contribution for a minimum of 20 years	17	0	0	17
С	Trees of low quality which are unremarkable, of limited merit and that are easily replaced, small-growing, young species which have a relatively low potential amenity value, and low landscape benefits. These trees typically include self-seeded trees of limited life span, small (below 150mm stem diameter) and young trees and trees of poor form and limited amenity value.	29	2	5	36
U	Trees which are in such a condition that they cannot realistically be retained as living trees in the context of the current land use for longer than 10 years and/or are considered to be unsuitable for retention in the proximity of new dwellings or areas of public open space.	5	0	0	5
	Total	52	2	5	59

6 ARBORICULTURAL IMPACT ASSESSMENT

6.1 Introduction

- i The arboricultural constraints, both above and below ground, identified during the tree survey (Section 5) and illustrated on the Tree Constraints Plan (Appendix A), have been used, through consultation with the client, to inform the proposed site layout design.
- The following arboricultural impact assessment evaluates the direct and indirect effects of the proposed design, with recommendations for appropriate mitigation where necessary. It takes account of the effects of any tree loss required to implement the design and any proposed construction activities which may have the potential to damage retained trees.

6.2 Trees Suitable for Retention

- Where possible, it is generally considered desirable for any Category 'A' and Category 'B' trees to be retained and appropriately integrated within the layout for new developments. Category 'U' trees are unsuitable for retention other than for the very short-term or exceptionally for their conservation value and therefore should not be considered to be a constraint to development.
- In assessing the probable impact of the proposed development on the trees and vice versa, and therefore identifying which trees are suitable for retention and integration within the context of the proposed layout, the following factors have all been considered:
 - Root Protection Areas for Retained Trees
 - Shading
 - Direct Damage
 - Construction Activity
 - Demolition/Ground Works
 - Future Pressure for Tree Removal and Pruning
 - Seasonal Nuisance
 - Infrastructure
 - Future Management

6.3 Root Protection Areas (RPAs)

- i Recommended Root Protection Areas (RPA) for all individual trees on or immediately adjacent to the survey area are detailed within the Tree Schedule (Appendix A) and illustrated on the Tree Constraints Plan (Appendix C).
- These RPAs have been calculated following the recommendations within BS5837:2012 Section 4.6 and are represented on the Tree Constraints Plan as a circle centred on the base of the tree's stem. Should any deviation from this circular RPA be considered appropriate, for example where previous site conditions (the presence of roads, structures, and underground apparatus), topography, or soil type/structure will have influenced root growth, any modifications to the RPA will be clearly explained and reflect a soundly based arboricultural assessment of the likely root distribution for the individual tree. Any such modified RPA will be of an overall area which is equivalent to the BS5837:2012 recommendation.
- iii Recommendations for RPAs for any groups of trees, woodlands, or hedgerows, where the positions of individual trees are not included on the provided topographical survey, also reflect a soundly based arboricultural assessment of the likely collective root distribution of the constituent trees.

6.4 Recommendations for Tree Removals

i The survey identified 3 individual trees which are unsuitable for retention due to their condition (in their location): T8 – Ash, T18 – Ash & T21 – Ash. These trees are recommended for removal in the interests of

- good arboricultural management. T43 Ash & T47 are not within proximity to the proposed development, therefore seen as suitable to retain as habitat (for a limited period).
- In addition, 1 individual trees and partial removal of 1 hedgerow have been identified as requiring removal solely to accommodate the proposed new site layout: T9 Ash, to accommodate the proposed access road into the site. H1 Mixed species, 4x approx. 3m section to accommodate the proposed footpaths through to the adjacent development to the east.
- iii Table 5 (section 7.1) below provides a summary of all recommended tree works (pruning and removals).
- iv All Arboricultural work should be carried out by qualified and competent Arborists working to BS 3998:2010 'Tree Work – Recommendations'.

6.5 Tree Loss Evaluation

- i As a result of the proposed removals of 1 low quality (Category C) trees and section of 1 low quality hedgerow, the site will be subject to a low impact to its arboricultural and amenity value.
- ii Any losses will be mitigated against/compensated for through appropriate new tree planting, as part of the overall landscaping scheme for the development with the aim of maintaining an appropriate amount of tree cover whilst improving the long term arboricultural value of the site.

6.6 Recommendations for Tree Pruning

- Any recommendations within the Tree Survey Schedule (Appendix A) details pruning works **solely** in the context of the current use of the site that are recommended in the interest of good arboricultural management of the trees irrespective of any changes in use of the site. These recommendations should not be considered as necessary to implement or facilitate the proposed development.
- ii Any additional pruning which is recommended solely to accommodate the proposed site layout (e.g. access facilitation pruning) is detailed within Table 5 (section 7.1).
- iii All Arboricultural work should be carried out by qualified and competent Arborists working to BS 3998:2010 'Tree Work – Recommendations'.

6.7 Tree Protection Plan

- i The Tree Protection Plan (Appendix D), when read in conjunction with this report, details the required tree protection and mitigation measures for all trees proposed to be retained and integrated within the proposed layout.
- ii The Tree Protection Plan is superimposed on the proposed layout and includes details of;
 - Trees selected for retention and trees proposed for removal.
 - The precise location and specification of protective barriers to form a construction exclusion zone around the retained trees.
 - The extent and type of any temporary ground protection, and/or any additional physical measures, that are recommended in association with any temporary access or other activities which are permitted within the construction exclusion zone.
 - The position, extent and general construction specification of any new permanent new hard surfacing within the RPA.

6.8 Shading

Although there are circumstances where shade from trees could be considered beneficial, excessive shading of buildings by trees can be a problem, particularly where it affects rooms which require natural light. Similarly, it is often considered that open spaces such as gardens and sitting areas benefit from direct

- sunlight, for at least part of the day, and therefore that excessive shading of these areas by trees is undesirable.
- In this instance, no further investigation, illustration or mitigation is considered necessary due to the generally favourable layout orientation which means that the development is not considered likely to be subjected to an unreasonable level of shading from trees.

6.9 Direct Damage

- i All new developments should consider the likelihood of direct damage occurring to any new structures, hard surfacing or associated utilities from incremental tree stem/root growth or mechanical damage resulting from encroachment of branches.
- ii The proposed layout locates all new structures and services outside of the recommended RPAs.
- iii For any proposed new planting, Table 3 below, taken from Annex A of BS 5837:2012, provides recommendations that are advised as minimum distances from structures and services for new tree plantings.

Table 3: Minimum distance between young trees or new planting and structure to avoid direct damage to a structure from future tree growth

Type of structure	Minimum distance between young trees or new planting and structure, in metres (m)		
	Stem dia. ≤300mm ^{A)}	Stem dia. 300mm to 600mm ^{A)}	Stem dia. ≥600mm ^A
Building and heavily loaded structures		0.5	1.2
Lightly loaded structures such as garages, porches etc.		0.7	1.5
Services			
≤1m deep	0.5	1.5	3.0
≥1m deep		1.0	2.0
Masonry boundary walls		1.0	2.0
In-situ concrete paths and drives	0.5	1.0	2.5
Paths and drives with flexible surfaces or paving slabs	0.7	1.5	3.0

A) Diameter of stem at 1.5m above ground level at maturity.

©The British Standards Institution 2012

6.10 Temporary Ground Protection

- i The proposed site layout does not include any conflict between the necessary construction working space and retained trees. Therefore, it is not considered that any temporary ground protection will be required to implement the development.
- ii British Standard 5837:2012 advises that temporary ground protection should be capable of supporting any traffic entering or using the site without being distorted or causing compaction to underlying soil and further provides the following note:

The ground protection might comprise one of the following:



- a) for pedestrian movements only, a single thickness of scaffold boards placed either on top of a driven scaffold frame, so as to form a suspended walkway, or on top of a compression-resistant layer (e.g. 100 mm depth of woodchip), laid onto a geotextile membrane;
- b) for pedestrian-operated plant up to a gross weight of 2 t, proprietary, inter-linked ground protection boards placed on top of a compression-resistant layer (e.g. 150 mm depth of woodchip), laid onto a geotextile membrane;
- c) for wheeled or tracked construction traffic exceeding 2 t gross weight, an alternative system (e.g. proprietary systems or pre-cast reinforced concrete slabs) to an engineering specification designed in conjunction with arboricultural advice, to accommodate the likely loading to which it will be subjected.
- Final on-site measurements should be taken to ascertain the extent of any tree protection measures and provide an indication of whether incursions, which have not been anticipated, into the RPAs of retained trees might prove necessary.

6.11 Excavation/Ground Works

- i The installation of any protective mitigation measures, if necessary, prior to the commencement of any works on site, will allow excavations and ground works to take place whilst minimising any anticipated adverse effect and/or impact on the retained trees.
- ii All plant and vehicles engaged in ground works should either operate outside the RPAs, or run on appropriate ground protection, if necessary, in the proximity of retained trees.
- Where trees stand adjacent to hard surfaces and/or buildings to be removed, excavation should be undertaken inwards, from within the footprint of the existing hard surfacing, or outside of the RPAs.

6.12 Construction Within the Root Protection Area

- The use of traditional strip foundations can result in extensive root loss and should be avoided. However, BS5837:2012 recommends that the insertion of specially engineered structures within RPAs may be justified if it enables the retention of a good quality tree (usually category A or B) that would otherwise be lost.
- ii The foundation design should minimise any adverse impact on the trees and should take into consideration all relevant site-specific constraints. In order to arrive at a suitable solution, the combined advice of the project arboriculturist and an engineer will be required.
- BS5837:2012 recommends that root damage can be minimised by using piles, located optimally to avoid any structural roots, by means of hand tools or compressed air soil displacement, to a minimum depth of 600mm, or beams laid at or above ground level to avoid tree roots.
- iv Where piling is to be installed near to trees, the smallest practical pile diameter should be used to reduce the possibility of striking major tree roots. Temporary ground protection, appropriate to the size of the piling rig in use, should be used as detailed above in section 6.6.
- v It may be appropriate for slabs for minor structures (e.g. a shed base) to be formed within the RPA. It should however be placed on the existing ground level with no new excavation and should not exceed an area greater that 20% of the unsurfaced ground within the RPA.
- vi The proposed layout does not include any construction within the RPA and so there is no requirement for any specially engineered structures in this instance.

6.13 Hard Surfacing Within the Root Protection Area

- It is not anticipated that the installation of any specially engineered hard surfaces to protect the roots of retained trees will be necessary in this instance. However, general guidance on such surfacing is provided below should a subsequent need arise.
- BS5837:2012 recommends that three-dimensional cellular confinement systems, incorporating geotextile or impermeable barriers as necessary, may be appropriate sub-base options for new hard surfacing with the RPA.
- A 'no-dig' design should be used which does not require excavation into the soil other that the removal, using hand tools, of any turf layer or other surface vegetation. The structure of the hard surface should be designed to avoid localised compaction and in all cases, the advice of a structural engineer should be sought to ensure that the design is suitable for the anticipated vehicle loads it will be subjected to.
- The new hard surfacing should be resistant to deformation by tree roots and should be set back from the tree's stem and above ground buttresses by a minimum distance of 500mm to allow for growth and movement. Where no-dig installations are proposed to be located particularly close to the main stems of retained trees then it is recommended that consideration is given to realigning the hard surfacing in order to reduce the total area (m²) of RPAs affected in order to reduce the likelihood for future pruning pressure and minimise the potential for any detrimental impact on the retained trees.
- V It is recommended that the total area for all new permanent hard surfacing should not exceed 20% of any existing unsurfaced ground within the RPA.
- vi Indicative cross-sectional drawings of a suitable three-dimensional cellular confinement system (CellWeb™) are shown below (Figure 2).

Tarmac Surface to Engineer's Details

Treated Timber Edging (Optional)

Treatex T300 Geotextile Separation Fabric

Cellweb tree root protection system

40/20mm clean angular stone

Figure 2: Cross section illustrating a permeable tarmac surface finish

6.14 Construction Activity

- i The installation of any recommended protective or mitigation measures prior to the commencement of any works on site will allow the development to take place whilst minimising any anticipated adverse effect and/or impact on the retained trees.
- ii All plant and vehicles engaged in construction works should either operate outside the RPA, and/or run-on appropriate ground protection.

6.15 Future Pressure for Tree Pruning/Removal

- Whilst the presence of retained trees can often enhance the immediate environment upon completion, any proposed layout should provide sufficient space that will allow for future tree growth and to provide a subsequently reduced need for future, frequent remedial pruning.
- The tree works detailed in Table 5 are considered, in this instance, to provide an environment and layout juxtaposition that will allow for the future growth of the retained trees whist minimising any immediate future pruning pressures.

6.16 Seasonal Nuisance

- Foliage, fruit, and cone fall can be considered by some to be a nuisance and requests to Local Planning Authorities to carry out pruning works to negate these issues are often refused due in part to their brief, seasonal nature of the problem.
- Providing a suitable juxtaposition when considering new layouts will help in minimising issues experienced by people living in proximity to trees.
- iii A certain level of leaf fall in the autumn will be inevitable due to the generally deciduous nature of the existing trees on the site. This it is however not considered to be unreasonable in the context of the site's use.

6.17 Infrastructure

- i Infrastructure requirements have been considered and there no evidence to suggest that retained trees will have an impact on lighting, signage, CCTV sightlines or visibility splays.
- Where the installation of any underground apparatus and drainage is considered necessary then particular care should be taken in its routeing and methods of installation and wherever possible be routed outside RPAs.
- Where routeing services outside RPAs is not possible then detailed plans showing the proposed routeing should be drawn up in conjunction with the project Arboriculturist. Trenchless insertion methods are considered appropriate for this purpose and British Standards 5837:2012 details solutions for differing utility apparatus requirements (see table 4 below).
- iv British Standards 5837:2012, Section 7.7.2 suggests that in the event roots can be retained and appropriately protected during exposure, then excavation using hand-held tools might be acceptable for shallow service runs. The National Joint Utilities Group's publication 'NJUG Volume 4' contains further guidelines on the installation of new underground services in proximity to trees.

Table 4: Trenchless solutions for differing utility apparatus installation requirements

Method	Accuracy	Bore dia. ^{A)}	Max sub. ^{B)} length	Applications	Not suitable for
Micro tunnelling	≤20	100 to 300	40	Gravity-fall pipes, deep apparatus, watercourse/roadway undercrossing	Low-cost projects due to relative expense
Surface-launched directional drilling	≈100	25 to 1,200	150	Pressure pipes, cables including fibre optic	Gravity-fall pipes, e.g. drains and sewers ^{c)}
Pipe ramming	≈150	150 to 2,000	70	Any large-bore pipes and ducts	Rocky and other heavily obstructed soils

Impact moling D)	≈50 ^{E)}	30 to 180 F)	40	Gas, water and cable	Any application that
				connections, e.g. from	requires accuracy over
				street to property	distances in excess of 5111

- A) Dependent on strata encountered.
- B) Maximum subterranean length.
- C) Pit-launched directional drilling can be used for gravity fall pipes up to 20m subterranean length.
- D) Impact moling (also known as thrust-bore) generally requires soft, cohesive soils.
- E) Substantial inverse relationship between accuracy and distance.
- F) Figures given relate to single pass up to 300mm bore achievable with multiple passes.

©The British Standards Institution 2012

6.18 Landscaping

- i BS 5837:2012 advises that any new tree planting and associated landscaping proposals should consider the ultimate height and spread, form, habit and colour, density of foliage, and maintenance implications, in relation to both the built form of the new development, and the retained landscape features.
- ii Consideration should also be given to the advice detailed in section 6.4 in respect of distances of newly planted trees in relation to new structures.
- For all new tree planting, the guidance within BS 8545:2014 'Trees: from nursery to independence in the landscape Recommendations' should be followed.

6.19 Issues to be addressed by an Arboricultural Method Statement

i The Arboricultural Method Statement (Section 7) details the general methodology for the implementation of those aspects of the proposed development that have the potential to result in damage to the retained trees.



7 ARBORICULTURAL METHOD STATEMENT

7.1 Recommended Tree Works/Removals

- i Tree works tabled below (Table 5) have been identified as a result of one or more of the following reasons:
 - to directly implement the proposal,
 - to facilitate the implementation and construction of the proposals,
 - to assist in the creation of a balanced and desirable layout juxtaposition and
 - in the interests of reasonable arboricultural management.
- ii All tree works should be carried out by qualified and competent Arborists working to BS 3998:2010 'Tree Work Recommendations'.

Table 5: Summary of Recommended Tree Works

Tree No.	Species	BS5837:2012 Category	Recommended Works
T8 T18 T21	Ash Ash	U	Remove - due to the condition of the trees, in the interests of good arboricultural management.
T43 T47	Ash Ash	U	Retain as habitat - due to the condition of the trees, they are not suitable within proximity of the development. The trees listed are not within proximity to the development, therefore seen as suitable to retain as habitat (for a limited period).
Т9	Ash	C2	Remove - to accommodate the proposed development.
H1	Mixed species	C2	Partial Removal - 4x approx. 3m section to accommodate the proposed footpaths through to the adjacent development to the east.
T48	Ash	C2	Maintain canopy clearance from unity line.
T5 T12 T13 T14 T15 T16 T17 T20 T22 T24 T25 T26 T27 T29 T30	Ash Ash Ash Ash Ash Ash Ash Field maple Ash Field maple Ash Field maple		Sever ivy at base of main stem.

T2	Ash	B2	Remove deadwood >250mm in diameter.
T3	Ash	B2	
T4	Ash	C2	
T5	Ash	C1	
T6	Field Maple	C2	
T11	Ash	C1	
T12	Ash	C1	
T13	Ash	C1	
T14	Ash	C1	
T15	Ash	C1	
T16	Ash	C1	
T17	Ash	B2	
T20	Ash	C1	

7.2 Summary of Mitigation

- i The table below summaries the mitigation methods required for the site, specific to any trees where their RPA may be subject to impact by the proposed development.
- ii Each specific requirement is detailed further in the subsequent sections of this report.

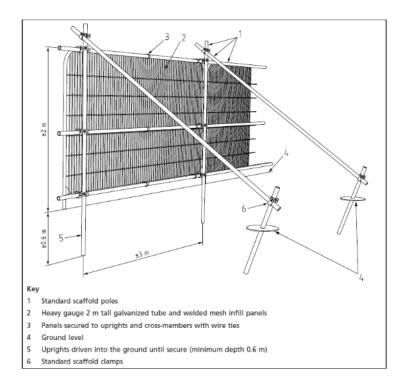
Table 6: Summary of Mitigation Requirements

Tree No.	Species	Works effecting	Mitigation Required
Throughout	the site	Retained trees in general proximity to the proposed construction works	Create a construction exclusion zone, by erecting and maintaining temporary tree protection fencing for the duration of the construction works.
		construction works	The tree protection fencing should be installed as detailed on the Tree Protection Plan (Appendix D).

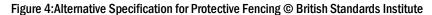
7.3 Erection of Protective Fencing

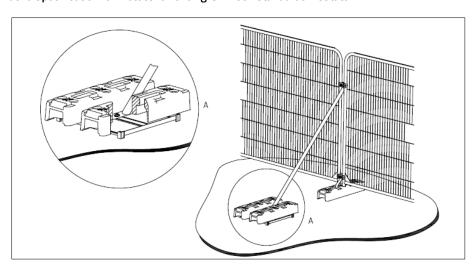
- It is recommended that temporary protective fencing should be erected in order to create a construction exclusion zone which adequately protects the retained trees from damage during the construction works. This fencing should be erected at the outset of the development works before any activities (including demolition and ground works) are carried out and materials/ plant are brought onto site.
- ii The recommended position for protective fencing is detailed on the Tree Protection Plan (Appendix D).
- The fencing should consist of a vertical and horizontal scaffold framework which is well braced to resist impacts as seen below in Figure 3.

Figure 3: Default specification for protective barrier © British Standards Institute



- iv All-weather warning notices should be attached to the fencing to clearly identify the area as a tree protection exclusion zone into which access is not permitted
- V Once erected, the protected area should be regarded as sacrosanct and the fencing should not be removed or altered unless recommended by the project Arboriculturist and, where necessary, approval from the local planning authority.
- vi Where the site circumstances and associated risk of damaging incursion into the RPAs do not necessitate the default level of protection, an alternative specification may be considered to be appropriate. For example, 2m tall welded mesh panels on rubber or concrete feet as illustrated below in Figure 4.





vii In this instance, it is considered that the associated risks to trees from the proposed development do not necessitate the default specification and therefore that use of the alternative specification will be appropriate.

7.4 Additional General Precautions Outside of the Exclusion Zone

- i Fires on site should be avoided wherever possible. Where they are unavoidable, they should be kept well away from the exclusion zone, and only lit in positions where heat will not affect foliage or branches. The potential size of a fire and wind direction should be taken into account, and it should be attended at all times until safe to leave.
- ii Any materials, fuel, or chemicals whose accidental spillage would cause damage to a tree should be stored and handled well away from the exclusion zone.

7.5 Site Monitoring

i Following consideration of the likely arboricultural impacts to the development, together with the recommended mitigation options, it is not considered that on-site arboricultural monitoring will necessary during the construction works.

7.6 Ground Works, Demolition & Construction Works

- Installation of all recommended protective mitigation measures prior to the commencement of any works, combined with use of temporary ground protection and/or the retention of existing hard surfacing within the RPAs, will allow the ground works to take place whilst minimising any adverse effect or impact on the retained trees.
- ii All plant and vehicles engaged in ground works should either operate outside the RPA or run-on temporary ground protection or existing hard standing, where appropriate.
- During ground works and demolition, the utmost caution should be used to not sever any roots, especially those measuring ≥25mm in diameter. Any roots uncovered roots should be wrapped/covered to prevent them from desiccation and rapid temperature changes (any wrapping should be removed prior to backfilling).
- In the case where plant or wide/tall loads are being used, it must be ensured that all parts of the equipment remain outside of the RPAs, in order that they can operate without coming into contact with any of the onsite or adjacent trees. All works must have appropriate supervision by a banksman, to ensure that adequate clearance from trees is maintained at all times.
- v Access facilitation pruning should not be necessary on site but if it does become necessary to maintain a safe clearance. All work must be approved by the project Arboriculturist and carried out by a qualified and competent Arborist working to BS 3998:2010.
- vi If damage occurs to part of a tree during the works, the project Arboriculturist must be contacted without delay.

7.7 Soil Compaction and Remediation Measures

- i Soil that has been compacted will not provide suitable conditions for the survival and growth of vegetation, whether existing or new, and is a common cause of post-construction tree loss on development sites.
- ii Compacted soil will adversely affect drainage, gas exchange, nutrient uptake, and organic content, and will seriously impede or restrict root growth.
- Soil compaction should be avoided around existing vegetation, including trees, and in areas where new planting or seeding is proposed.

- iv Where soil compaction has occurred near to existing trees, remedial works might include sub-soil aeration using compressed air, and the addition of other materials, preferably of a bulky, organic nature (but excluding peat), to improve structure.
- v Heavy mechanical cultivation such as ploughing or rotavating should not occur within the RPA.
- vi Any cultivation operations should be undertaken carefully by hand to minimize damage to the tree, particularly the roots.
- vii Decompaction measures include forking, spiking, soil augering and tilthed radial trenching. Care should be taken during such operations to minimize the risk of further damage of tree roots.

7.8 Contractors Storage, Parking & Access

- Provision should be made for welfare facilities, the site office, contractor parking, storage for materials, plant and spoil, and space for mixing, all outside of the RPAs of retained trees.
- In this instance, it is considered that there is sufficient space for provision of the above, without placing significant constraints on the working space available for the construction and its associated activities.

7.9 Completion

- At the completion of the construction works, before removal of any of the tree protection measure at the completion of the project, it is recommended that the advice of the project Arboriculturist is sought regarding whether a re-survey of the retained trees is necessary for signs or symptoms of damage and/or stress that the construction may have caused.
- The protective fencing and ground protection measures should remain in position until its use is considered unnecessary and any risk of damage to the retained trees and/or their respective RPAs e.g. soil compaction from vehicular plant or machinery, has completely passed.

7.10 Tree Planting & After Care

- i When planning or implementing any new tree planting scheme, it is recommended that the guidance within BS 8545:2014 'Trees: from nursery to independence in the landscape Recommendations' is followed.
- ii The following points summarise good after care for newly planted trees with an additional consideration to any necessary formative, corrective and maintenance pruning:
- Water the trees immediately after planting and weekly throughout the first growing season by allowing 10 20 litres of water for each tree. This is especially important during prolonged periods of dry weather in which case the frequency of watering may need to be increased.
- iv Do not allow weeds or grass to grow within a 500mm radius of the stem.
- v Maintain an organic mulch (e.g. composted woodchip or bark) to a minimum depth of 75mm for a radius of 500mm around the base of new trees.
- vi At the end of each growing season, check that tree-ties are not damaging the tree stems and loosen if necessary.
- vii Ensure that the tree stakes remain firm while the new planting becomes established and only remove when the tree can support itself, usually after a period of 2 -3 years.
- viii Carry out formative pruning to the young trees by removing dead, weak, and crossing branches, epicormic growth, and suckers arising from the roots.

7.11 Contacts

i RammSanderson Ltd. 0115 930 2493, info@rammsanderson.com

Appendix A: Tree Schedule

Tree Nº	Species	Age	Height (m)	Dia (mm)	С	rown Sp	read (m)		Life Exp	Cat	Cond	General Observations	Preliminary Management	RPA (m²)	RPA Radius
			(,	()	N	E	S	W	- .h				Recommendations	(/	(m)
T1	Ash	М	16	711	7	7	7	7	20+	B2	Fair	Located on northern boundary, multi-stemmed structure from base.	No work recommended at present time.	227	8.5
T2	Ash	M	15	650 (Est)	7	4	7	7	20+	B2	Fair	Located on northern boundary, deadwood within canopy, limited VTA from dense ground vegetation/ivy cover.	Remove deadwood >25mm (over the road).	191	7.8
Т3	Ash	М	15	830 (Est)	7	7	7	5	20+	B2	Fair	Located on northern boundary, deadwood within canopy.	Remove deadwood >25mm (over the road).	314	10
T4	Ash	М	10	400 (Est)	5	4	5	5	10+	C2	Fair	Located on northern boundary, deadwood within canopy.	Remove deadwood >25mm (over the road).	72	4.8
T5	Ash	M	15	930	7	7	7	7	10+	C1	Poor	Located on northern boundary, failed main leader, major deadwood throughout canopy, limited VTA from dense ground vegetation/ivy cover, low vitality, die back within upper canopy (no systems of ash dieback present at the time of survey).	Remove deadwood >25mm (over the road). Sever ivy from base. Annual monitoring.	394	11.2
Т6	Field Maple	M	15	250	5	2	4	5	10+	C2	Fair	Not plotted, Located on northern boundary, surprised growth from surrounding canopy.	Remove deadwood >25mm (over the road). Annual monitoring.	28	3
Т7	Ash	М	10	290	4	3	4	4	10+	C2	Fair	Not plotted, Located on northern boundary,	No work recommended at present time.	38	3.5

Tree Nº	Species	Age	Height (m)	Dia (mm)	N C	rown Sp	oread (m s) w	Life Exp	Cat	Cond	General Observations	Preliminary Management Recommendations	RPA (m²)	RPA Radius (m)
Т8	Ash	M	15	670	7	7	7	7	<10	U	Poor	Located on northern boundary adjacent to main road, major deadwood throughout, low vitality and leaf cover, die back within throughout canopy, multiple woodpecker holes on main leader.	Remove tree.	201	8
Т9	Ash	М	10	398	3	4	3	2	10+	C2	Fair	Located on northern boundary, slightly suppressed growth.	No work recommended at present time.	72	4.8
T10	Ash	М	9	393	3	2	4	4	10+	C2	Fair	Located on northern boundary.	No work recommended at present time.	69	4.7
T11	Ash	M	15	240	3	2	2	3	10+	C1	Poor	Located on northern boundary, major deadwood, low vitality.	Remove deadwood >25mm (over the road).	26	2.9
T12	Ash	M	15	260	3	2	2	3	10+	C1	Poor	Located on northern boundary, major deadwood, low vitality, with dense ivy cover on main stem.	Annual monitoring. Remove deadwood >25mm (over the road). Sever ivy from base. Annual monitoring.	30	3.1
T13	Ash	M	15	441	4	4	6	4	10+	C1	Poor	Located on northern boundary, major deadwood, low vitality, with dense ivy cover on main stem.	Remove deadwood >25mm (over the road). Sever ivy from base. Annual monitoring.	88	5.3
T14	Ash	М	15	474	6	4	6	4	10+	C1	Poor	Located on northern boundary, major deadwood,	Remove deadwood >25mm (over the road).	102	5.7

Tree Nº	Species	Age	Height (m)	Dia (mm)	C N	rown Sp E	read (m) s) W	Life Exp	Cat	Cond	General Observations	Preliminary Management Recommendations	RPA (m²)	RPA Radius (m)
												low vitality, with dense ivy cover on main stem.	Sever ivy from base. Annual monitoring.		
T15	Ash	М	15	210	3	2	2	3	10+	C1	Poor	Tree not plotted on topo. Located on northern boundary, major deadwood, low vitality, with dense ivy cover on main stem.	Remove deadwood >25mm (over the road). Sever ivy from base. Annual monitoring.	20	2.5
T16	Ash	M	15	210	3	2	2	3	10+	C1	Poor	Tree not plotted on topo. Located on northern boundary, major deadwood, low vitality, with dense ivy cover on main stem.	Remove deadwood >25mm (over the road). Sever ivy from base. Annual monitoring.	20	2.5
T17	Ash	M	15	716	7	7	7	7	10+	B2	Fair	Located on northern boundary, minor deadwood, dense ivy cover on main stem.	Remove deadwood >25mm (over the road). Sever ivy from base.	232	8.6
T18	Ash	M	12	620	4	7	7	5	<10	U	Poor	Located on northern boundary adjacent to main road, mostly standing dead.	Remove tree.	172	7.4
T19	Ash	M	15	572	5	4	4	4	10+	C1	Fair	Located on northern boundary, with dense ivy cover.	Sever ivy from base.	150	6.9
T20	Ash	M	15	300	3	2	2	3	10+	C1	Fair	Tree not plotted on topo. Located on northern boundary, deadwood, with dense ivy cover on main stem.	Remove deadwood >25mm (over the road). Sever ivy from base.	41	3.6
T21	Ash	M	12	550	4	6	6	5	<10	U	Poor	Located on northern boundary adjacent to main road, within decline.	Remove tree.	137	6.6



Tree Nº	Species	Age	Height (m)	Dia (mm)	N	Crown Sp	oread (m)) W	Life Exp	Cat	Cond	General Observations	Preliminary Management Recommendations	RPA (m²)	RPA Radius (m)
T22	Field Maple	M	9	361	4	4	4	4	10+	C1	Fair	Located on northern boundary, dense ivy cover	Sever ivy from base.	58	4.3
T23	Ash	M	15	310	4	2	2	4	10+	C1	Poor	Located on northern boundary, shallow branch cavity on secondary leader.	Annual monitoring.	43	3.7
T24	Ash	M	15	470	4	4	4	4	10+	C1	Poor	Located on northern boundary, with dense ivy cover on main stem.	Annual monitoring. Sever ivy from base.	99	5.6
T25	Field Maple	M	9	280	6	4	4	6	10+	C1	Fair	Located on northern boundary, with dense ivy cover on main stem.	Sever ivy from base.	36	3.4
T26	Ash	M	9	380	5	5	5	5	10+	C1	Fair	Located on northern boundary, with dense ivy cover on main stem.	Sever ivy from base.	66	4.6
T27	Ash	M	9	300	4	5	5	4	10+	C1	Fair	Located on northern boundary, with dense ivy cover on main stem.	Sever ivy from base.	41	3.6
T28	Ash	M	16	917	7	7	7	7	20+	B2	Fair	Located on northern boundary.	No work recommended at present time.	380	11
T29	Field Maple	M	8	340	3	4	4	6	10+	C1	Fair	Tree not plotted on topo, Located on northern boundary, with dense ivy cover.	Sever ivy from base.	53	4.1
T30	Field Maple	M	8	328	3	4	4	6	10+	C1	Fair	Tree not plotted on topo, Located on northern boundary, with dense ivy cover.	Sever ivy from base.	48	3.9
T31	English Oak	М	10	840	7	7	7	7	20+	B2	Poor	Located within field boundary to the southern aspect, deadwood (typical of species), shallow trunk cavity from base to 2m.	Annual monitoring.	321	10.1



Tree Nº	Species	Age	Height (m)	Dia (mm)	C	Crown Sp	oread (m))	Life Exp	Cat	Cond	General Observations	Preliminary Management	RPA (m²)	RPA Radius
			. ,	, ,	N	E	S	W					Recommendations	. ,	(m)
T32	Field Maple	М	8	430	4	5	5	5	20+	B2	Fair	Tree is located along the eastern boundary of the site, within field boundary.	No work recommended at present time.	85	5.2
T33	Field Maple	M	8	350	5	5	4	5	20+	B2	Fair	Tree is located along the eastern boundary of the site, within field boundary.	No work recommended at present time.	55	4.2
T34	Field Maple	М	8	360	4	5	5	5	20+	B2	Fair	Tree is located along the eastern boundary of the site, within field boundary.	No work recommended at present time.	58	4.3
T35	Field Maple	М	8	360	5	5	4	5	20+	B2	Fair	Tree is located along the eastern boundary of the site, within field boundary.	No work recommended at present time.	58	4.3
T36	Sycamore	М	8	380	5	5	5	5	20+	B2	Fair	Tree is located along the eastern boundary of the site, within field boundary.	No work recommended at present time.	66	4.6
Т37	Sycamore	М	8	246	5	5	5	5	20+	B2	Fair	Tree is located along the eastern boundary of the site, within field boundary.	No work recommended at present time.	28	3
T38	Crab Apple	M	8	396	4	4	4	4	20+	B2	Fair	Tree is located along the eastern boundary of the site, within field boundary.	No work recommended at present time.	72	4.8
T39	Sycamore	M	11	566	5	5	5	5	20+	B2	Fair	Tree is located along the eastern boundary of the site, within field boundary.	No work recommended at present time.	145	6.8
T40	Sycamore	M	11	509	5	5	5	5	20+	B2	Fair	Tree is located along the eastern boundary of the site, within field boundary.	No work recommended at present time.	117	6.1
T41	Field Maple	М	10	330	5	5	4	5	20+	B2	Fair	Tree is located along the eastern boundary of the site, within field boundary.	No work recommended at present time.	50	4

Tree Nº	Species	Age	Height (m)	Dia (mm)	C	rown Sp	read (m))	Life Exp	Cat	Cond	General Observations	Preliminary Management	RPA (m²)	RPA Radius
.,			(111)	(11111)	N	E	S	W	LAP				Recommendations	(111)	(m)
T42	Field Maple	M	10	453	5	5	4	5	20+	B2	Fair	Located on eastern boundary	No work recommended at present time.	92	5.4
T43	Ash	M	9	620	4	4	4	4	<10	U	Poor	Located on northern boundary, with fungal fruiting body at base.	Remove tree.	172	7.4
T44	Ash	M	9	600	4	4	4	6	10+	C2	Fair	Located on northern boundary, with a moderate amount of deadwood within canopy.	No work recommended at present time.	163	7.2
T45	Ash	M	9	500	6	6	6	6	10+	C2	Fair	Located on northern boundary, with a moderate amount of deadwood within canopy.	No work recommended at present time.	113	6
T46	Ash	M	9	650	6	6	6	6	10+	C2	Poor	Located on northern boundary, deadwood present, unity line through canopy, multiple woodpecker holes on main leader.	Annual monitoring. Maintain clearance from unity line.	191	7.8
T47	Ash	M	9	620	5	5	5	5	<10	U	Poor	Located on northern boundary, deadwood present, unity line through canopy, within heavy decline.	Remove tree.	172	7.4
T48	Ash	M	9	650	6	6	6	6	10+	C2	Poor	Located on northern boundary, deadwood present, unity line through canopy.	Annual monitoring. Maintain clearance from unity line.	191	7.8
T49	English Oak	М	14	750	7	7	7	7	40+	A1	Fair	Located adjacent to offsite private garden.	Annual monitoring.	255	9

								,							
Tree Nº	Species	Age	Height (m)	Dia (mm)	N	Crown Sp E	oread (m s) w	Life Exp	Cat	Cond	General Observations	Preliminary Management Recommendations	RPA (m²)	RPA Radius (m)
T50	Wych Elm	М	9	150	2	2	2	2	10+	C2	Fair	Located within hedgerow along western boundary.	No work recommended at present time.	10	1.8
T51	Hornbeam	М	9	150	3	3	3	3	10+	C2	Fair	Located within hedgerow along western boundary.	No work recommended at present time.	10	1.8
T52	Ash	М	9	806	5	5	5	5	10+	C2	Fair	Located offsite.	/	296	9.7
G1	Field Maple, Hawthorn, Ash, Elder, Hazel	EM	8 (Avg)	150 (Avg)	/	/	/	/	10+	C2	Fair	Mixed, understory/small diameter species.	No work recommended at present time.	/	1.8
G2	Field Maple, Hawthorn, Ash, Elder, Hazel, Blackthorn	EM	8 (Avg)	150 (Avg)	/	/	/	/	10+	C2	Fair	Mixed, boundary group, providing landscape screening.	No work recommended at present time.	/	1.8
H1	Hawthorn, Hazel, Ash, Blackthorn, Elder, Field Maple	SM	4 (Avg)	60 (Avg)	/	/	/	/	10+	C2	Fair	Previously maintained field boundary.	No work recommended at present time.	/	0.7
H2	Hawthorn, Hazel, Ash, Blackthorn, Elder, Field Maple	SM	4 (Avg)	60 (Avg)	/	/	/	/	10+	C2	Fair	Previously maintained field boundary.	No work recommended at present time.	/	0.7
НЗ	Hawthorn, Hazel, Ash, Blackthorn, Field Maple	SM	3 (Avg)	60 (Avg)	/	/	/	/	10+	C2	Fair	Previously maintained field boundary.	No work recommended at present time.	/	0.7
H4	Hawthorn, Hazel, Ash, Blackthorn, Field Maple, Wych Elm	SM	3 (Avg)	100 (Avg)	/	/	/	/	10+	C2	Fair	Previously maintained field boundary.	No work recommended at present time.	/	1.2

Appendix B: Key to Species Scientific Names

Common Name	Scientific Name
Ash	Fraxinus excelsior
Blackthorn	Prunus spinosa
Crab apple	Malus sylvestris
English oak	Quercus robur
Elder	Sambucus nigra
Field maple	Acer campestre
Hawthorn	Crataegus monogyna
Hazel	Corylus avellana
Hornbeam	Carpinus betulus
Horse chestnut	Aesculus hippocastanum
Sycamore	Acer pseudoplatanus
Wych elm	Ulmus glabra



